

TEACHER GUIDE

| • Assessment Rubric | 4 |
|--|---|
| • How Is Our Resource Organized? | 5 |
| Bloom's Taxonomy for Reading Comprehension | 6 |
| • Vocabulary | 6 |



STUDENT HANDOUTS

| Reading | Compre | hension – | Five | Themes | of G | Geograph | \mathbf{V} |
|---------|--------|-----------|------|---------|------|----------|--------------|
| Reading | Compie | - | | 1 nemes | | icograph | У |

| 1. Location | ••• |
|---|-----|
| 2. Place | 7 |
| 3. Human and Environmental Interactions | ••• |
| 4. Movement | |
| 5. Regions | ••• |
| • Crossword | 1 |
| • Word Search | 2 |
| • Comprehension Quiz 1 | 3 |
| EASY MARKING [™] ANSWER KEY 1 | 5 |



6 BONUS Activity Pages! Additional worksheets for your students

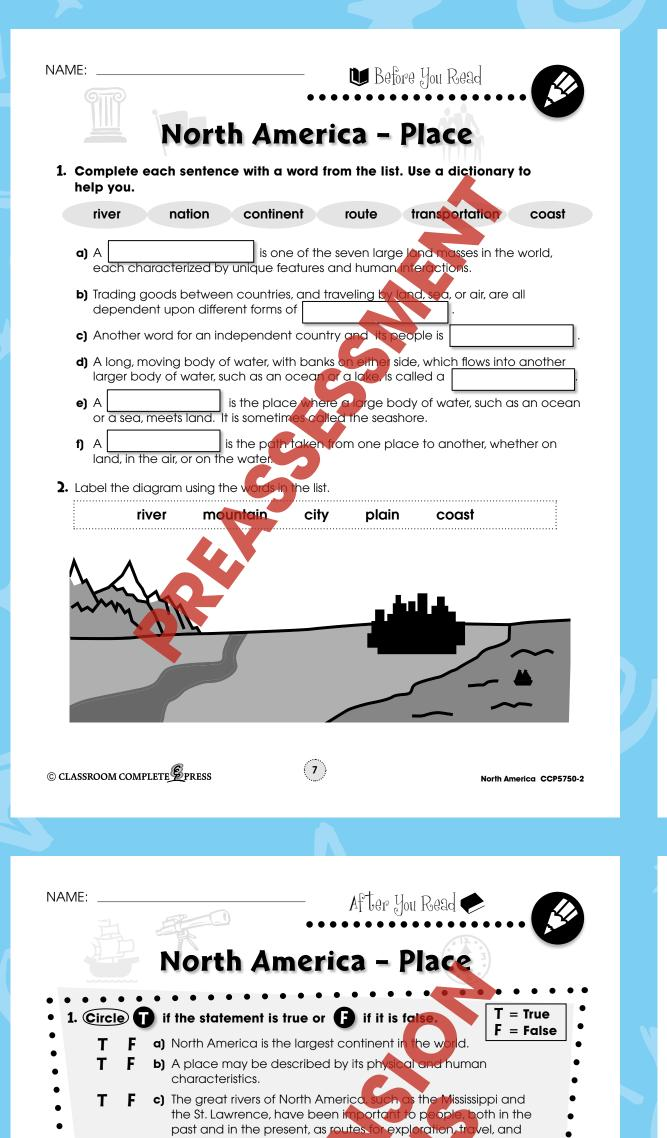
- Go to our website: www.classroomcompletepress.com/bonus
- Enter item CC5750
- Enter pass code CC5750D








North America CCP5750-2



North America – Place

hen we describe place, we look at those things that make a place unique. Sometimes we tell about the physical characteristics of a place, such as mountain ranges or valleys. Sometimes we describe the wildlife or vegetation of a place, while at other times we might identify where and why people live in a certain place.

North America is the world's third largest continent. It is a place made up of three very large **nations**, The United States, Canada, and Mexico, and several smaller countries found in the Caribbean and Central America. It has many unique physical characteristics.



The western part of North America is characterized by the Rocky **Mountains**. They are young mountains, and are tall, sharp, and snow-capped. The eastern part of the continent has the Appalachian mountain range. These mountains are old, rounded, and tree-covered. Between them, flat and wide, are the Great **Plains** and prairies.

There are many great **rivers** in North America. The Mississippi and the Missouri flow through the Great Plains into the Gulf of Mexico. The Mackenzie flows into the Arctic Ocean. The St. Lawrence flows from the Great Lakes to the Atlantic Ocean. They were all once important **routes** for exploration, but now serve as important passages for travel and shipping.

What are some of North America's major physical characteristics?

While most people in North America live in towns and **cities**, people can be found living in almost every **region**. Many people live along the eastern and western **coasts** and along the great rivers. Large North American cities, such as New York, Los Angeles, San Francisco, New Orleans, Chicago, Toronto, and Montreal, are located beside rivers, lakes, or oceans because they need water for **transportation**.

8

© CLASSROOM COMPLETE

North America CCP5750-2



- T F d) Many large North American cities were established in their locations because they were close to large bodies of water necessary for transportation.
 T F e) There are four Great Lakes
- 2. Put a check mark (1) next to the answer that is most correct.

transportation.

a) People can be found living throughout North America, but especially near which geographic feature?

. . . .

- A mountain ranges
- **B** icy cold climates
- OC The Great Pla
- **D** large bodies of water, such as oceans, lakes, and rivers
- b) The Rocky Mountains are relatively young mountains, and are tall, sharp, and snow-capped. The Appalachian Mountains are much older, and have been worn down by the passage of time. What are the features of the Appalachian Mountains?
 A wide and flat
 - **B** stilltall, yet rounded and tree-covered
 - OC covered by jungle
 - O Delong, with banks on both sides
- c) Which area of North America has the largest collection of fresh water lakes in the world?
 - **A** The Great Plains
 - \bigcirc **B** the arctic
 - **C** The Great Lakes
 - **D** hot and humid jungles

© CLASSROOM COMPLETE

9

North America CCP5750-2

Research

5. When we learn about place, we are trying to decide which characteristics show how one place is unique from others. One thing that makes a place unique is the wildlife we find in that place. Conduct some research to find out which animals are unique to North America. Try to find ten special animals. Collect your findings in a chart like the one below.



6. Another unique feature of a place is the language, or languages, spoken there. Research the languages spoken in five North American countries. Record your findings in a chart like the one below.

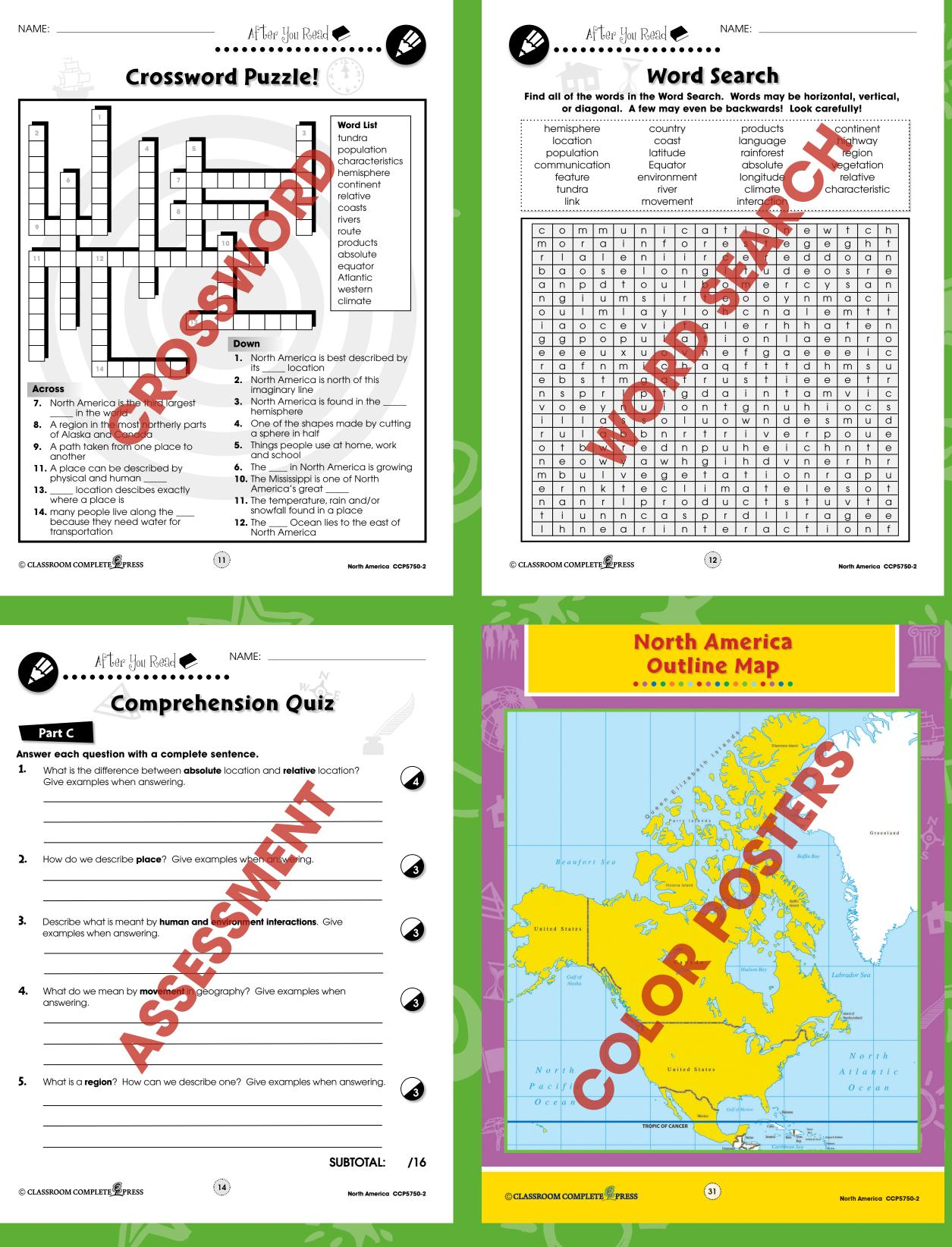
| Country Name | Languages Spoken (i.e., official language(s), and others spoken) |
|---------------|---|
| United States | |
| Canada | |

7. Learn more about the Mississippi River by conducting some simple research. Where does the Mississippi River begin? How long is it? Which states does it pass through? Into which large body of water does it flow? Which famous city is located at the Mississippi delta, near the mouth of the river? Record your findings on a separate piece of paper.

© CLASSROOM COMPLETE



North America CCP5750-2





NAME: _

North America - Place

Answer each question with a complete sentence.

After You Read 🌪

3. Why did many of North America's largest cities develop on large bodies of water?

4. Which major bodies of water surround North America?

Research

5. When we learn about place, we are trying to decide which characteristics show how one place is unique from others. One thing that makes a place unique is the wildlife we find in that place. Conduct some research to find out which animals are unique to North America. Try to find ten special animals. Collect your findings in a chart like the one below.

| | Animal Species Name | Where it lives in North America (i.e., mountains, swamp, forest, desert, etc.) |
|-------------|------------------------------|--|
| | | |
| | unique feature of a place is | |
| Research | | ve North American countries. Record your |
| findinas ir | n a chart like the one below | /. |

| Country Name | Languages Spoken (i.e., official language(s), and others spoken) |
|---------------|---|
| United States | |
| Canada | |

7. Learn more about the Mississippi River by conducting some simple research. Where does the Mississippi River begin? How long is it? Which states does it pass through? Into which large body of water does it flow? Which famous city is located at the Mississippi delta, near the mouth of the river? Record your findings on a separate piece of paper.







need for water for transportation



Arctic Ocean, Atlantic Ocean, Pacific Ocean

Down:

Across:

9. route

nswers will vary

6.

7.

Beg

5.

3. western

4. hemisphere Answers will vary

5. products



Iowa, Illinois, Missouri, Arkansas, Tennessee, Kentucky, Mississippi, Louisiana; Flows into Gulf of Mexico; New Orleans located at Mississippi delta





